



Guglielmo Pristeri, Salvatore Pappalardo, Daniele Codato, Federico Gianoli, Massimo De Marchi University of Padova, Department of Civil, Environmental and Architectural Engineering

An Open Multi-User Platform in Support of Urban Development: The DATA webGIS

RealCORP - 23rd International Conference on Urban Planning and Regional Development in the Information Society Expanding cities – Diminishing space

4-6 April, 2018 TU Wien, Austria



Developing Abandoned Transurban Areas











- -Regional Operative Programme 'Veneto' / European Social Fund 2014-2020
- -Dept.s of Civil, Architectural and Environmental Engineering + Industrial Engineering
- -6 research fellows / scientific investigators + 12 operative partner companies
- -Goal: designing transformation pilot scenarios for abandoned transurban areas

Luigi Stendardo | Massimo De Marchi | Andrea Giordano | Maria Cristina Lavagnolo | Michelangelo Savino Guglielmo Pristeri | Davide Barbato | Stefanos Antoniadis | Enrico Redetti | Rachele Malesani | Giulia Pettoello



DATA project: 6 topics



- 1. WebGIS and data mining
- 2. Building and land information modeling
- 3. Pilot scenarios design
- 4. Urban planning and feasibility studies
- 5. Urban mining
- 6. Data management and ICT

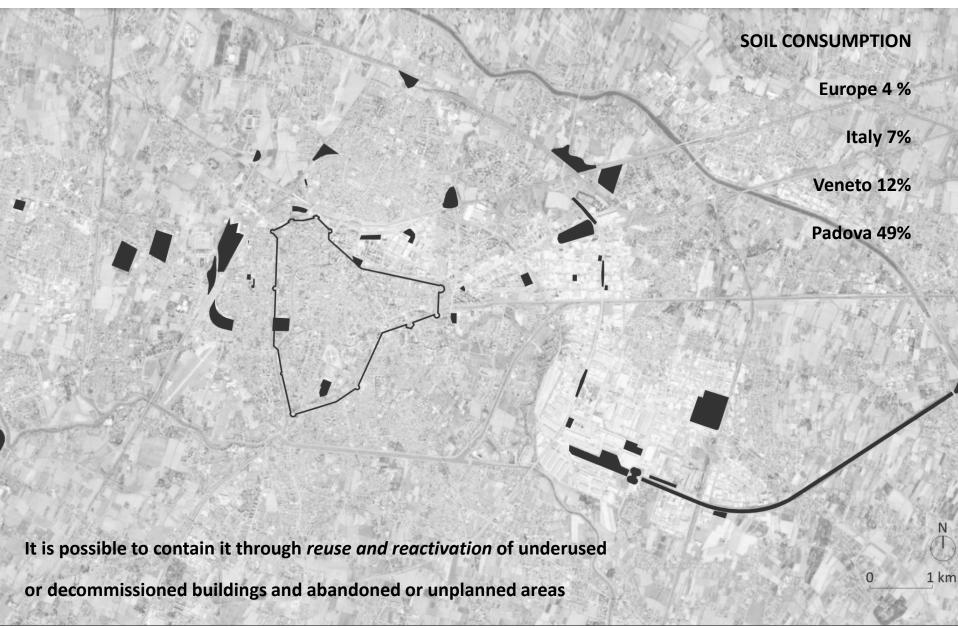


DATA project: 6 topics



- 1. WebGIS and data mining
- 2. Building and land information modeling
- 3. Pilot scenarios design
- 4. Urban planning and feasibility studies
- 5. Urban mining
- 6. Data management and ICT

Padova: abandoned areas



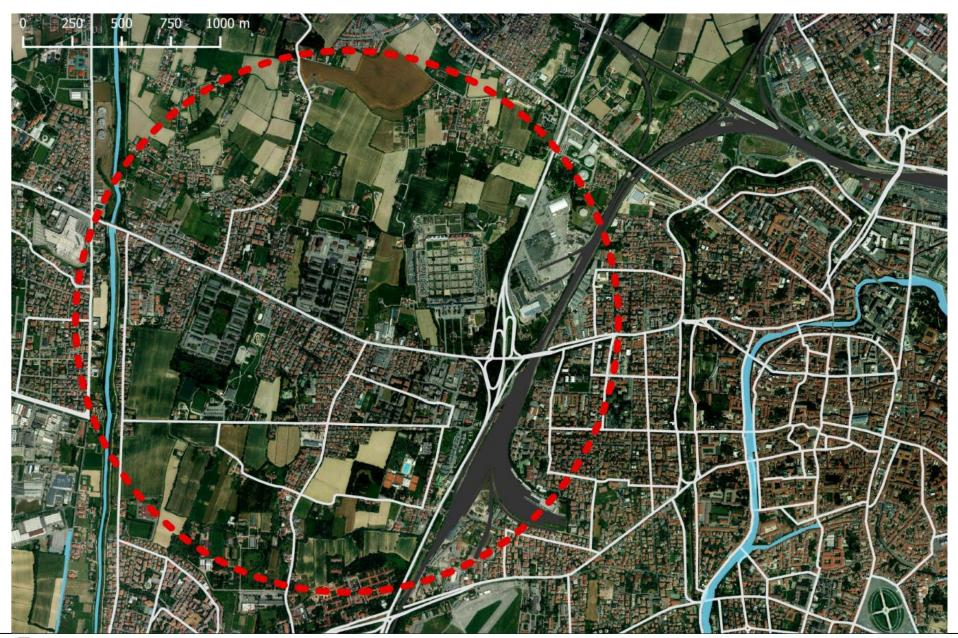


Research area: West Padova



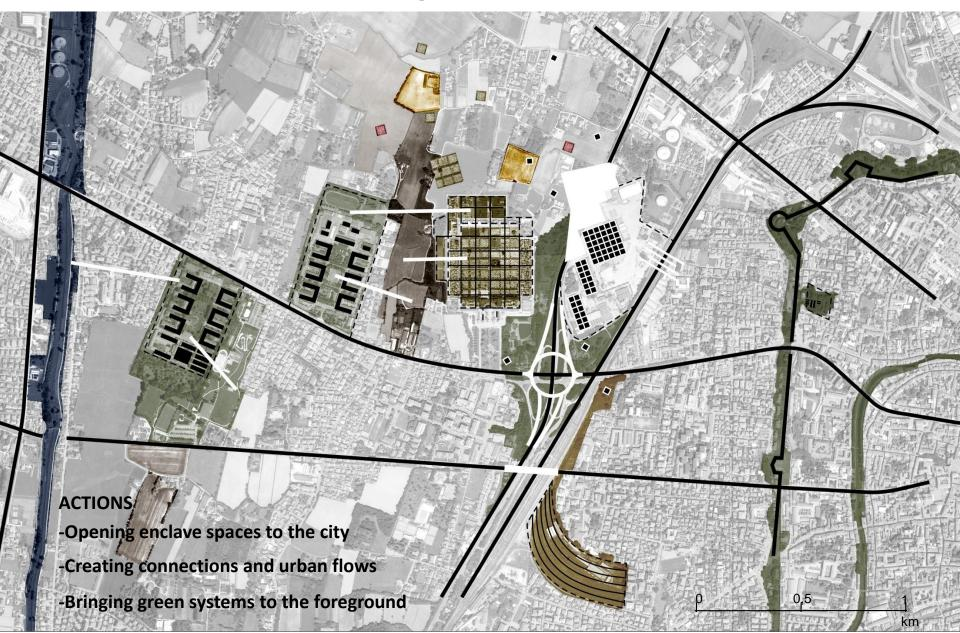


Research area: West Padova





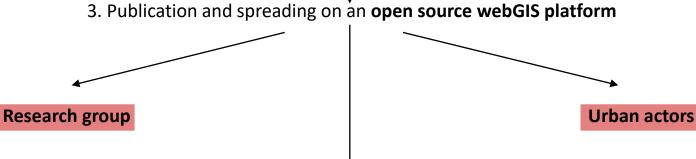
Design scenarios





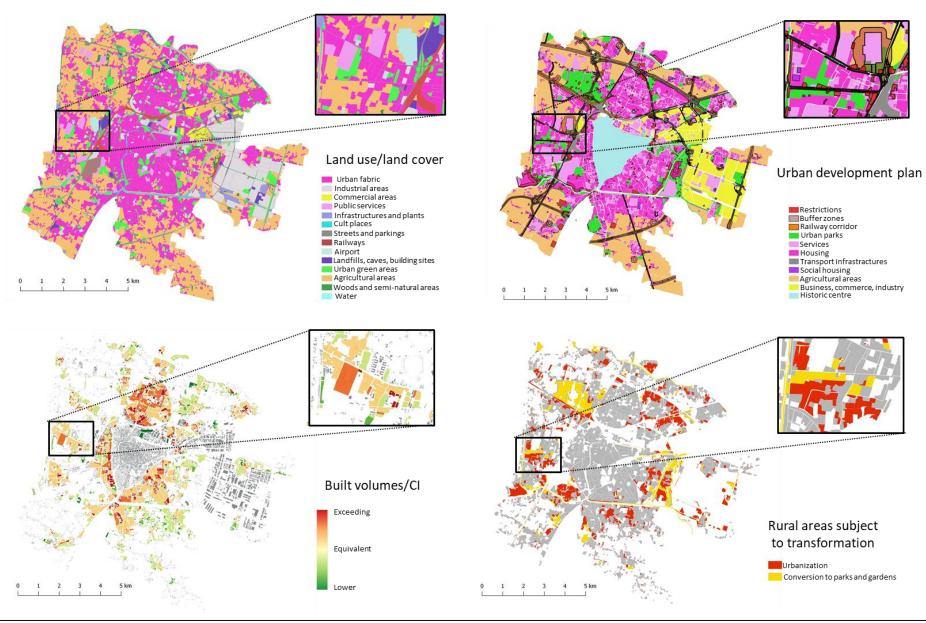
Topic #1: WebGIS and data mining

- 1. Collection/check of **multiscale base data** useful for the project:
 - Aerial photos and historical maps
 - Cadastre and other building maps
 - Social data
 - Environmental data
 - Land use/land cover
 - Transport networks
 - Urban planning maps
- 2. Processing and map production in support of design scenarios



4. Arrangement of update and maintenance plans for the platform

City-scale map production





On field GIS mapping



Detailed field survey through mobile GIS application Qfield

DATA COLLECTED

- -Number of dwelling units
- -Numer of stages
- -Maintenance state
- -Business activities
- -Number of private car places
- -Presence of gardens

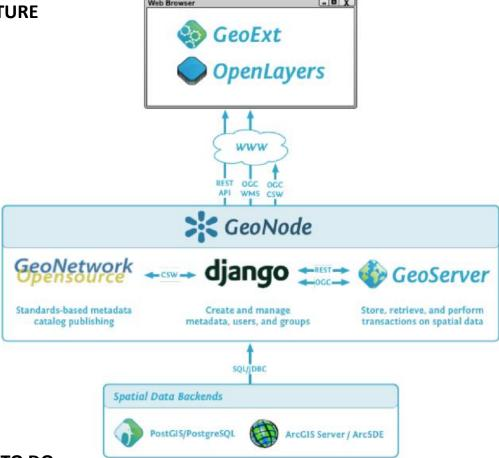
Collected data were combined to elaborate an attractiveness index

Maintenance state



WebGIS platform: web architecture and functions

GEONODE ARCHITECTURE



WHAT IT IS POSSIBLE TO DO

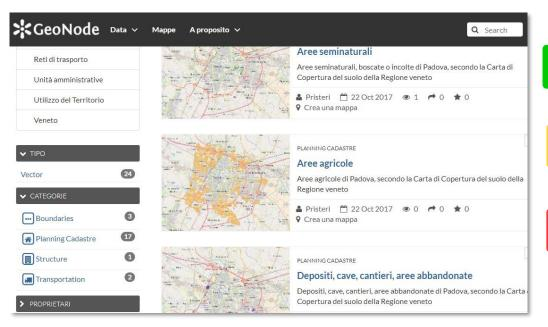
- Publish vector and raster layers
- Edit graphic styles
- Create maps
- Set up and manage metadata

- Upload documents
- Consult features
- Edit and download data
- Comment and give feedbacks on content quality



WebGIS platform: use and interaction

GEONODE: USER INTERFACE



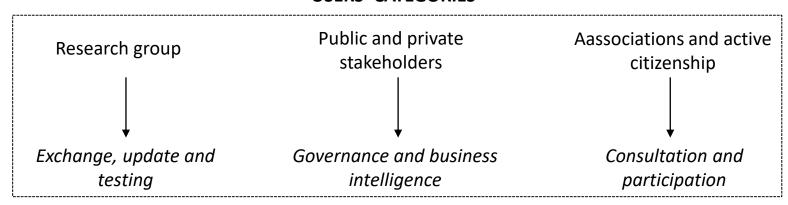
EXTERNAL USERS ACCESSIBILITY LEVELS

A. Data viewing, interrogation and download

B. Data viewing and interrogation

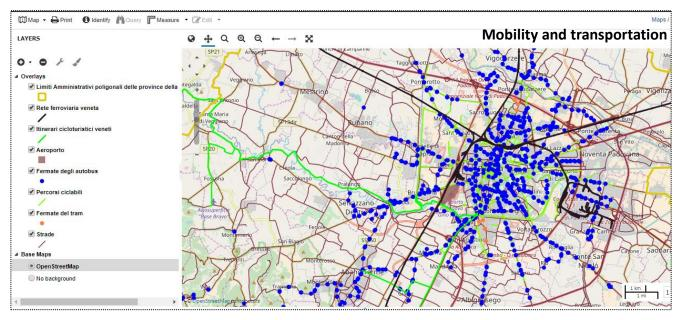
C. No access to data

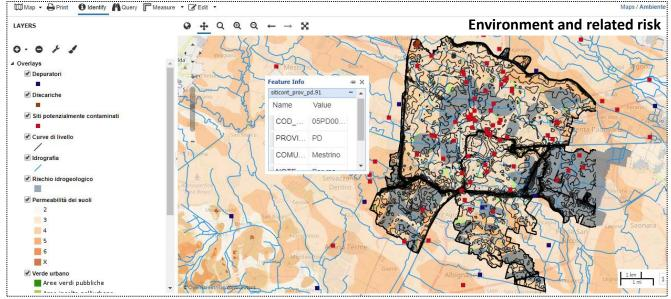
USERS' CATEGORIES





WebGIS platform: map creation and consulting





GeoNode allows to create **maps** by overlaying two or more layers.

One can insert:

- -layers from local database;
- -external layers, through wms services.

For all layers and maps it is possible to:

- -consult feature attributes
- -measure distances
- -write queries
- -view metadata.

Maps on DATA platform include :

- -land cover
- -Intervention Plan
- -mobility and transportation
- -environment and related risks



WebGIS platform: future development

- Integration with further data and analysis
- Public release of the platform and spreading campaign
 - Platform update and maintenance
 - Presentation of the project's final results
 - Integration into a connected management system
 - Future maintenance plans (beyond DATA)



Thank you for listening

Guglielmo Pristeri guglielmo.pristeri@unipd.it

