

FROM MIGRATION TO URBAN SPRAWL

Isabelle Loris & Ann Pisman







LAYOUT PRESENTATION

"From migration to urban sprawl in Flanders (Belgium)"

- Migration: major flows internal and external
- Suburbanization
- Policy respons: spatial planning
- Case Belgium / Flanders

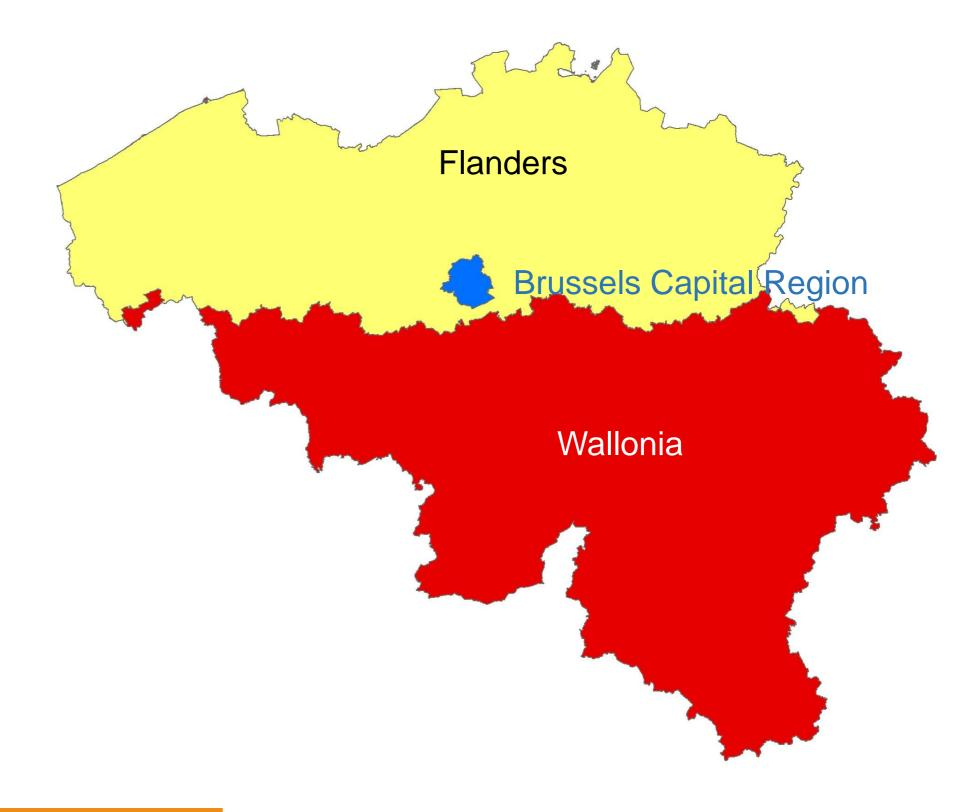






BELGIUM IN BRIEF











BELGIUM IN BRIEF

- 3 regions: Flanders, Wallonia, and the Brussels Capital Region
- Spatial planning is a regional competence
 - focus on Flanders







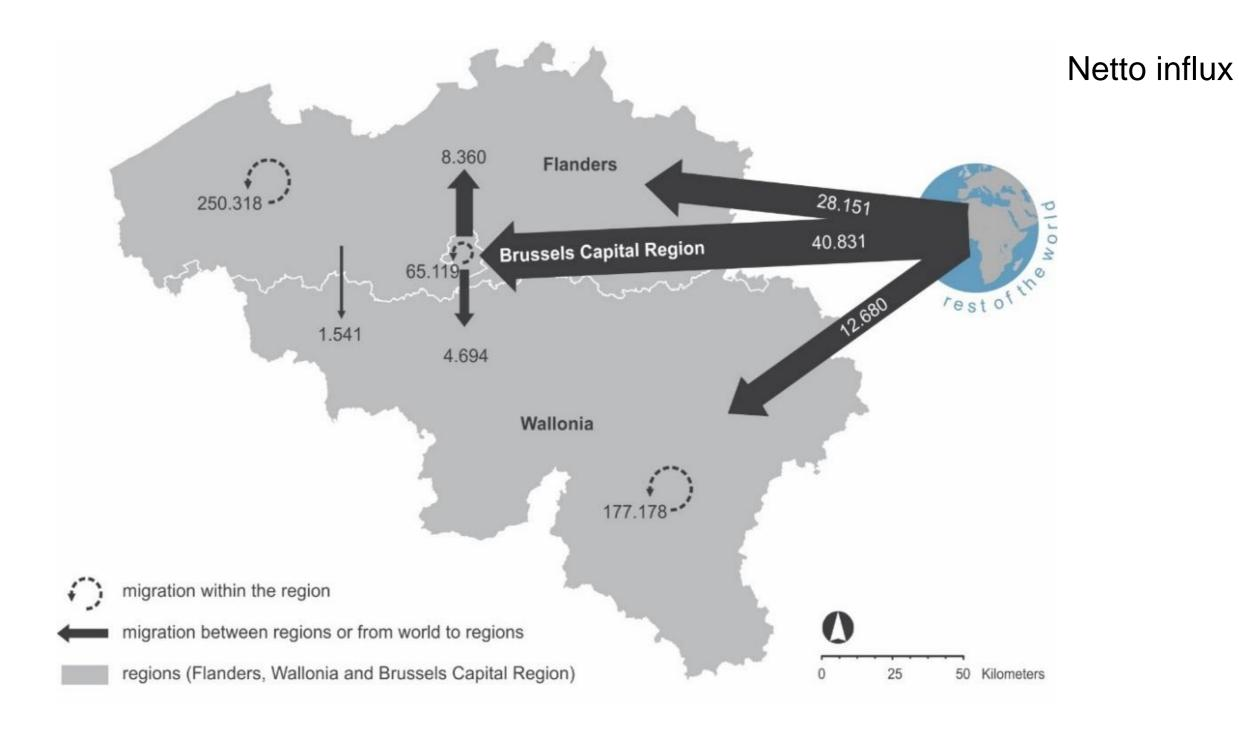
MIGRATION







EXTERNAL MIGRATION

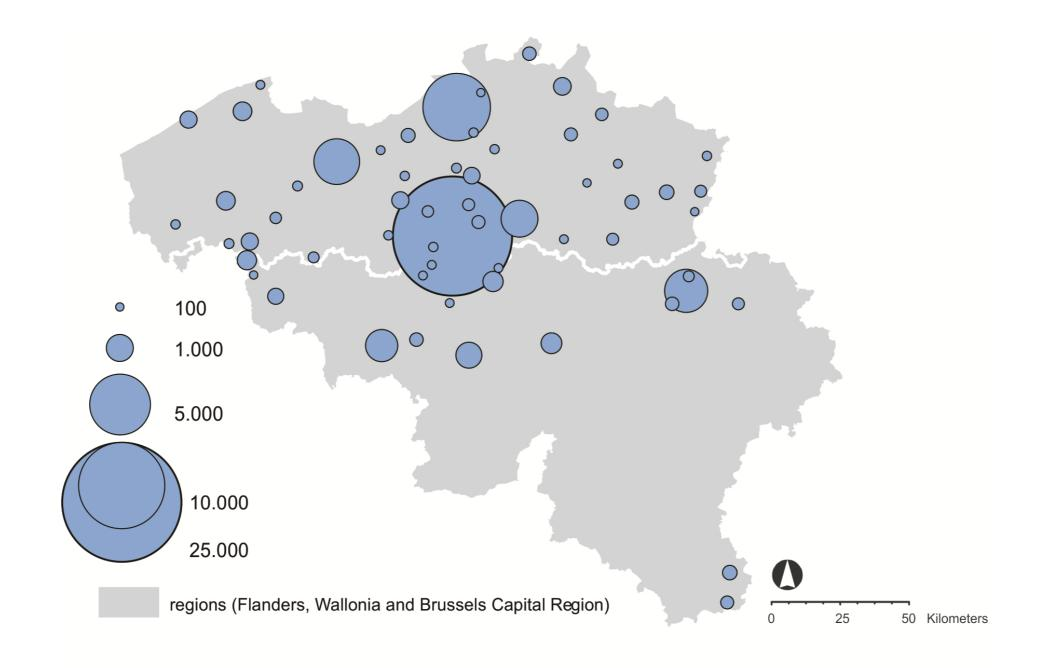








EXTERNAL MIGRATION



To major cities

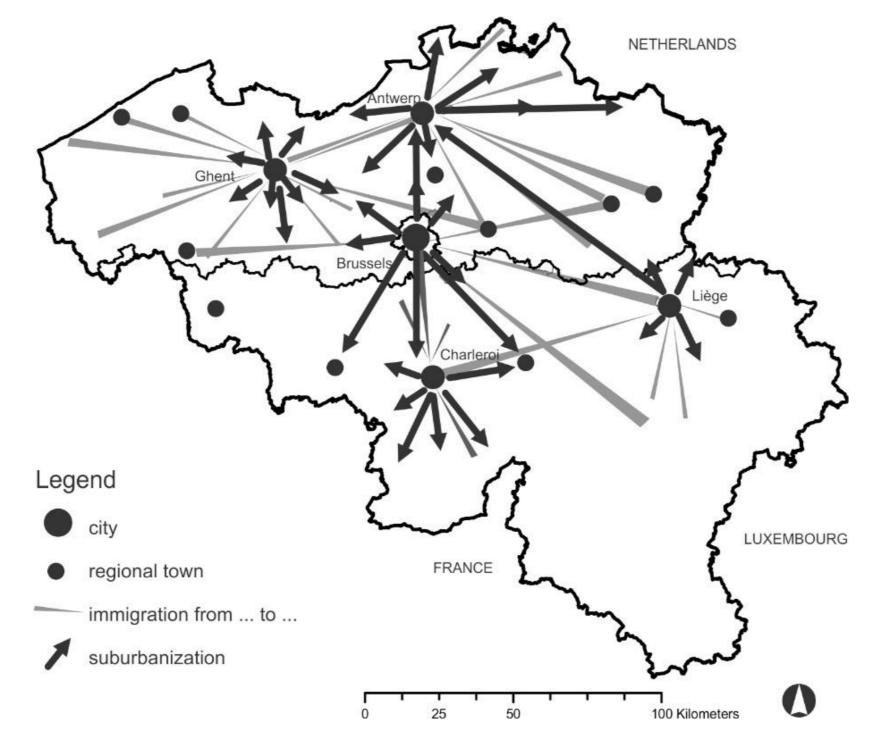
Saldo of external migration in the Belgium, in absolute numbers in 2015. Only numbers above 100 are displayed. Source: Processed data from the Flanders Government - Research Centre Flanders (2016).







INTERNAL MIGRATION



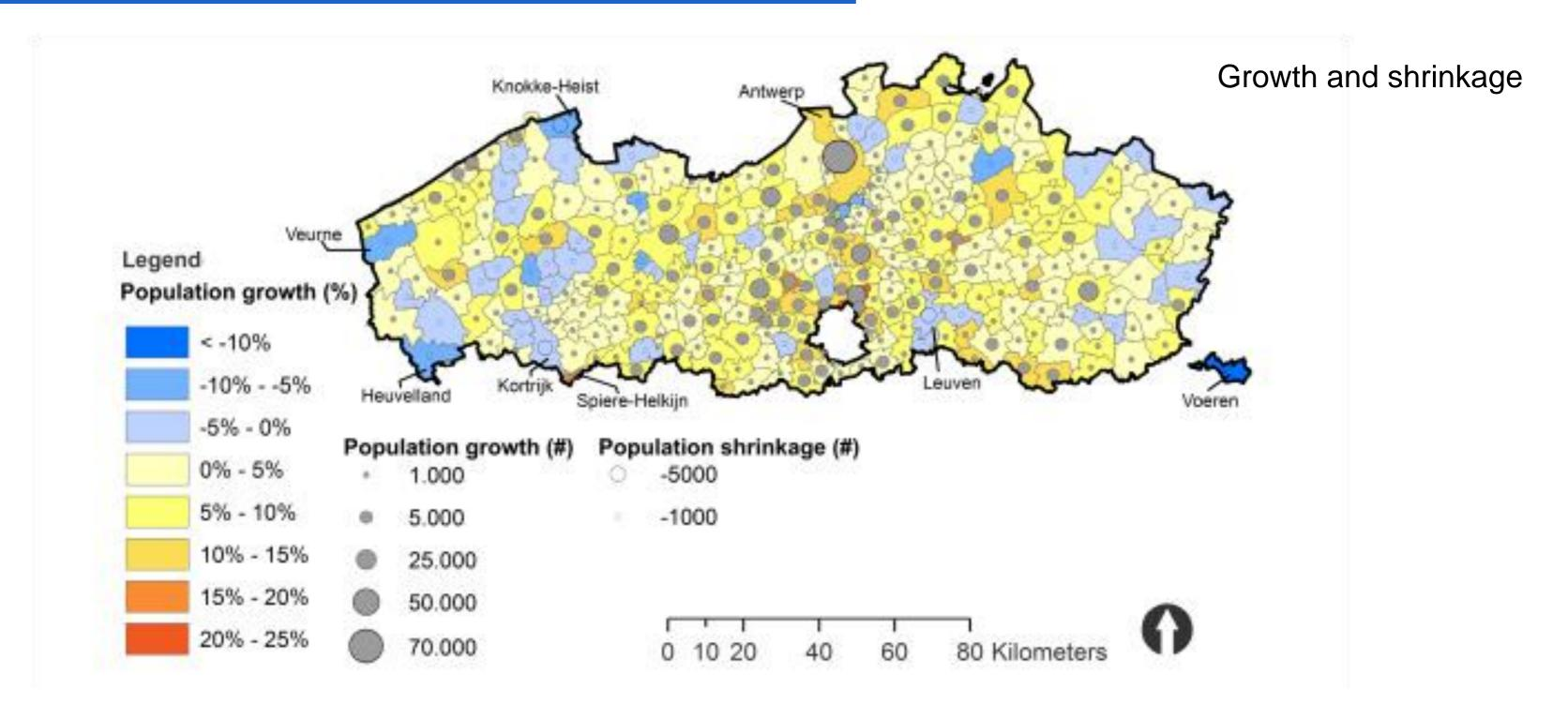
From city to suburbs







POPULATION FORECASTS










SUBURBANIZATION







SPRAWL

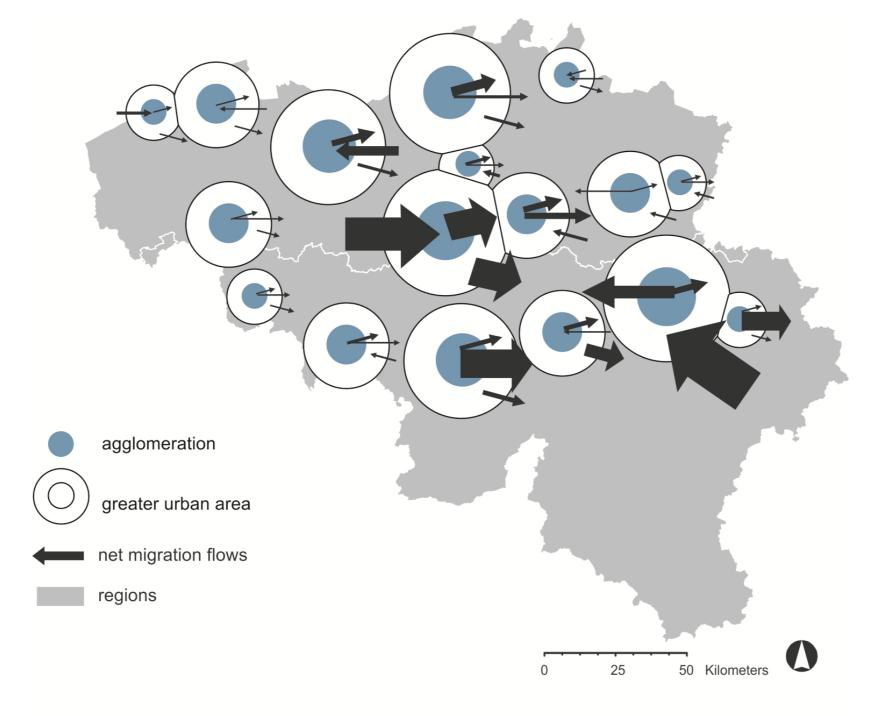








SPRAWL



From city centre to suburbs

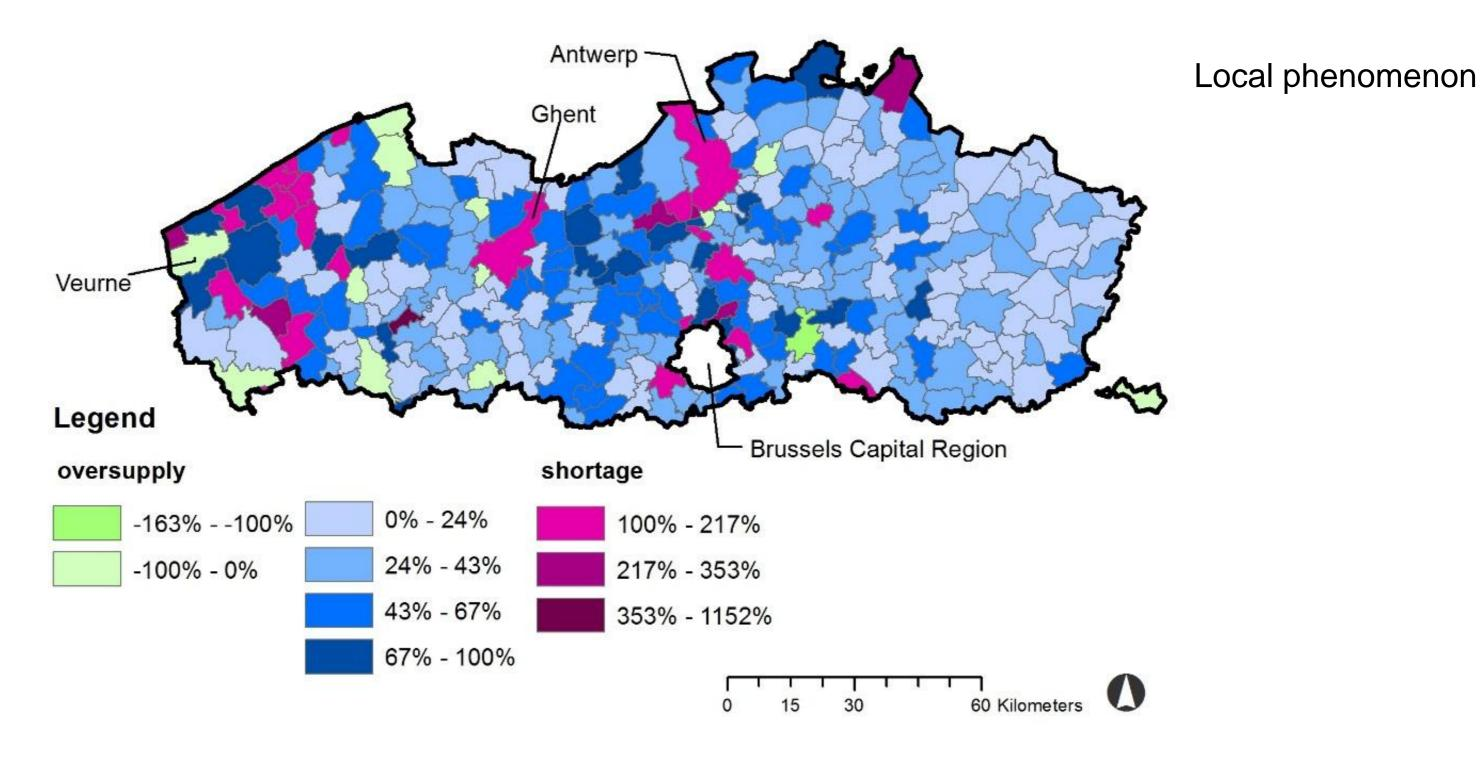
Net internal migration flows to and from the Belgium agglomerations, numbers in 2015. Source: Processed data from the Flanders Government - Research Centre Flanders (2016).







HOUSING PRESSURE

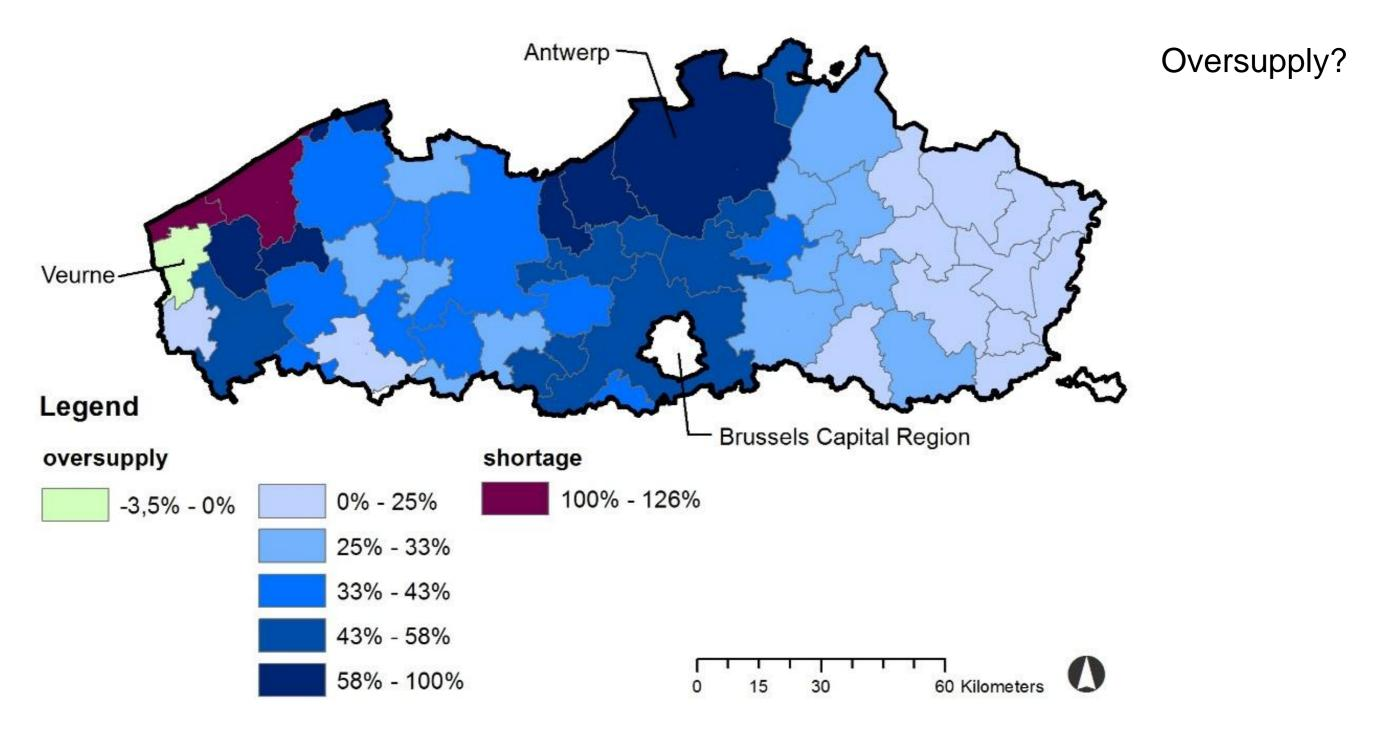








HOUSING MARKET AREAS









POLICY RESPONS







CULTURE VS. SPATIAL POLICY

- Oversupply on building plots
- Building culture in Belgium/Flanders: detached homes
- Policy: restrict supply
 - TOD (transport oriented development)
 - a territorial policy is needed to differentiate spatial policy between rural and urban areas









Isabelle Loris Ann Pisman

CENTER FOR MOBILITY AND SPATIAL PLANNING

E isabelle.loris@ugent.be

T +32 9 331 32 51

M +32 496 56 72 43

www.planning.ugent.be

f Ghent University

@ugent

in Ghent University





